

Finding the Line of Best Fit:

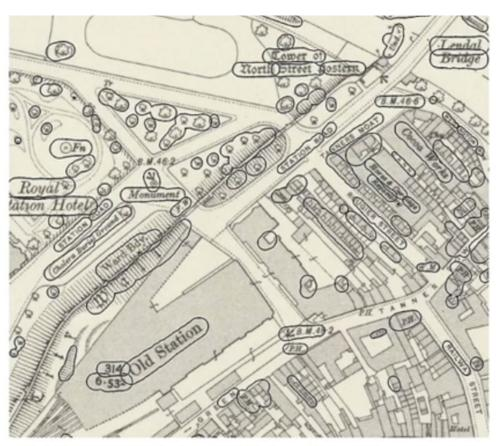
A Case Study in Cloud Transfer with the Sanborn Maps Collection

Jaime Mears, LC Labs

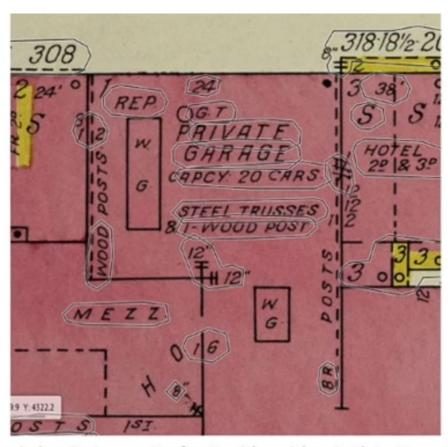
Alice Goldfarb, LC Labs

Rachel Trent, LC Geography and Map Division

Sanborn Maps + Machine Reading Maps



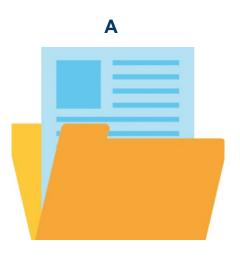
Yorkshire CLXXIV.6 Revised: 1907, Published: 1909. National Library of Scotland Processed with mapKurator

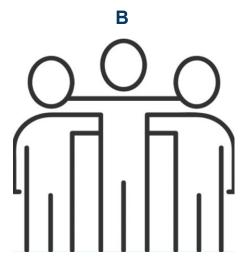


Sanborn Fire Insurance Map from New Orleans, Orleans Parish, Louisiana.

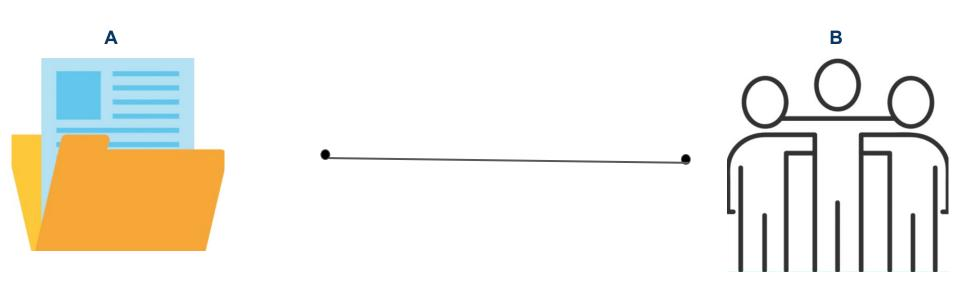
Processed with mapKurator

How do you get 64 TBs of maps (A) at the LC to a research team in Minnesota and the UK (B) using cloud infrastructure while conforming to agency security requirements and a researcher grant deadline??

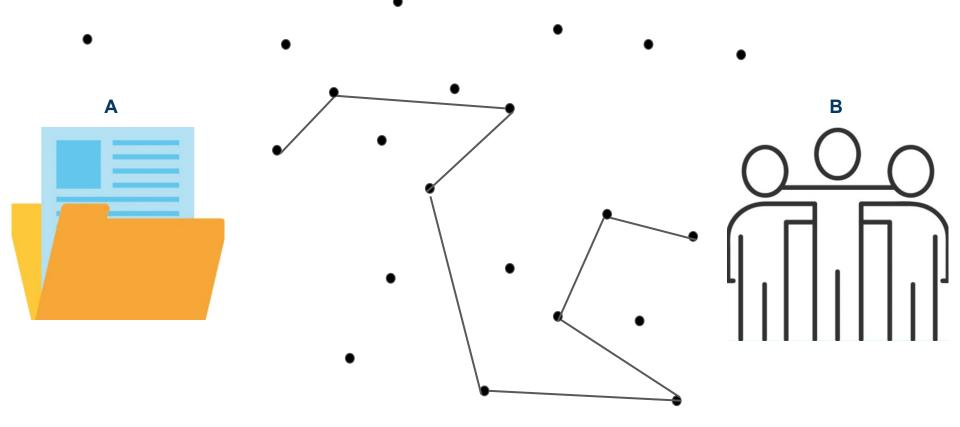




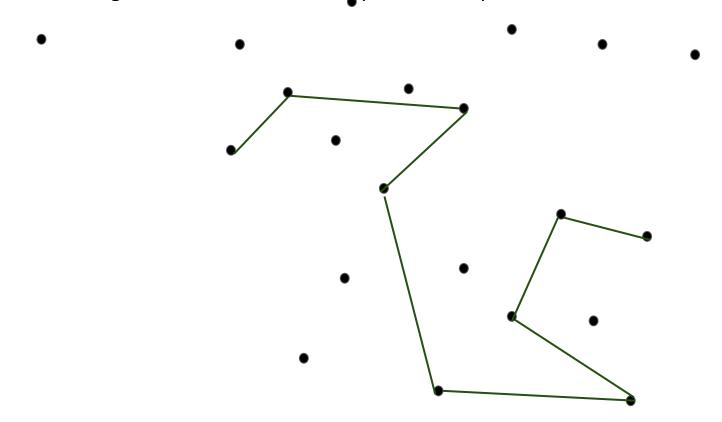
You'd think it'd be something like this, a straight line from A to B.




But in our experience, it was more like this. Testing multiple option with shifting requirements, just trying to find a line of best fit.



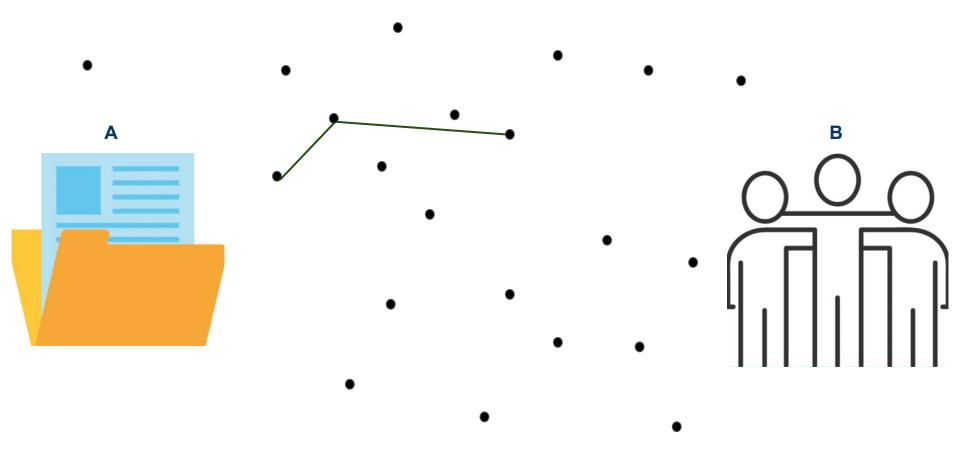
Cloud infrastructure presents seemingly a universe of possibilities for hosting and transferring data, and each of these possibilities presents another variable on the journey.



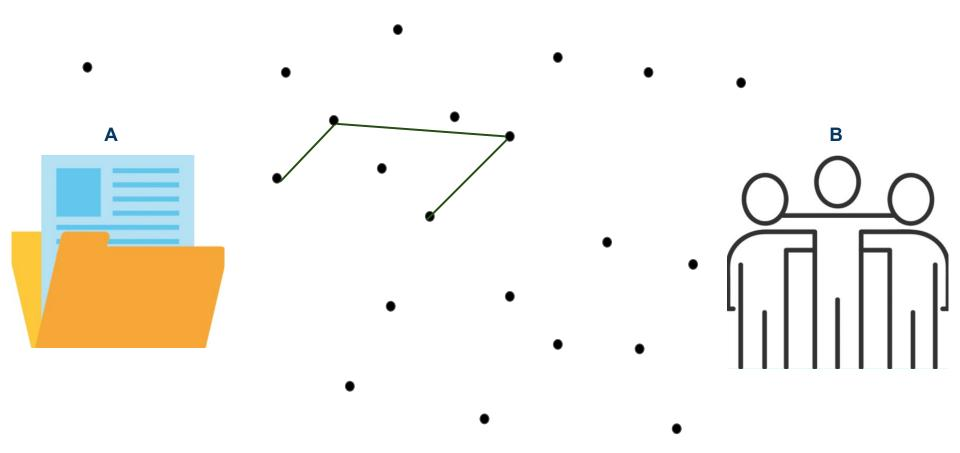
And so our story begins - with a cooperative agreement!



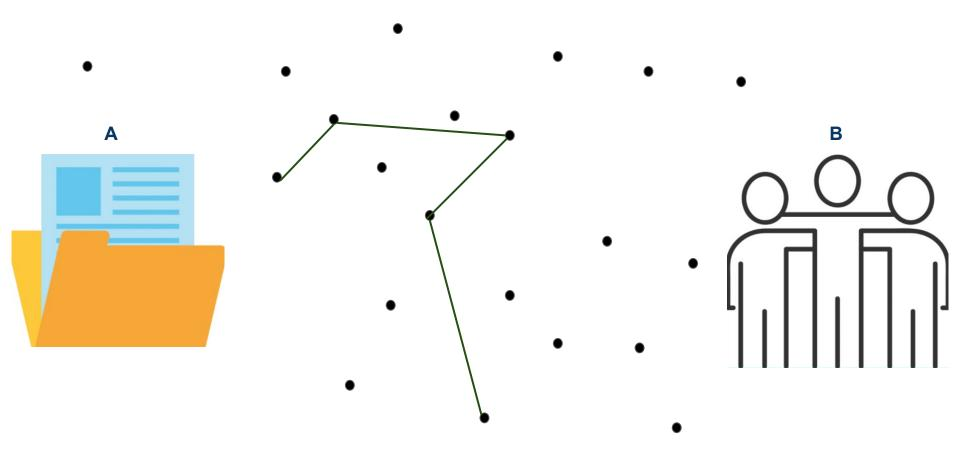
Then we learned more, and Azure was only available for a sample of dataset.



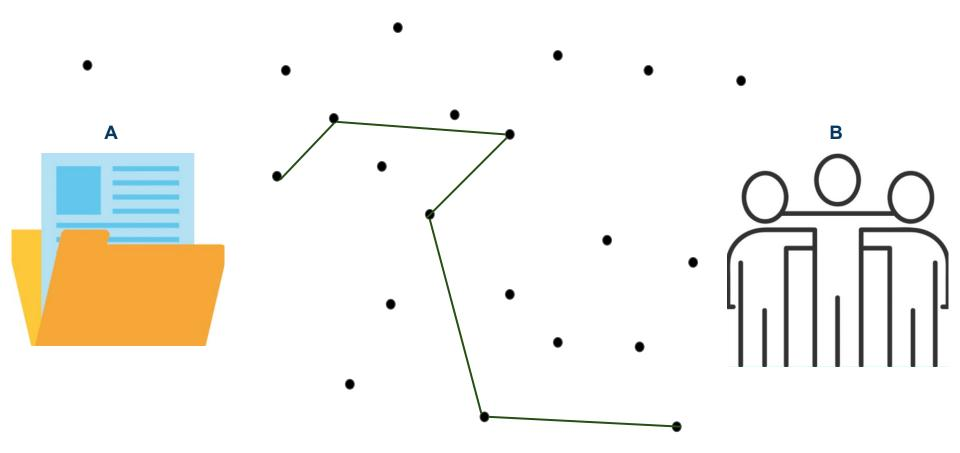
Registry of Open Data on AWS?



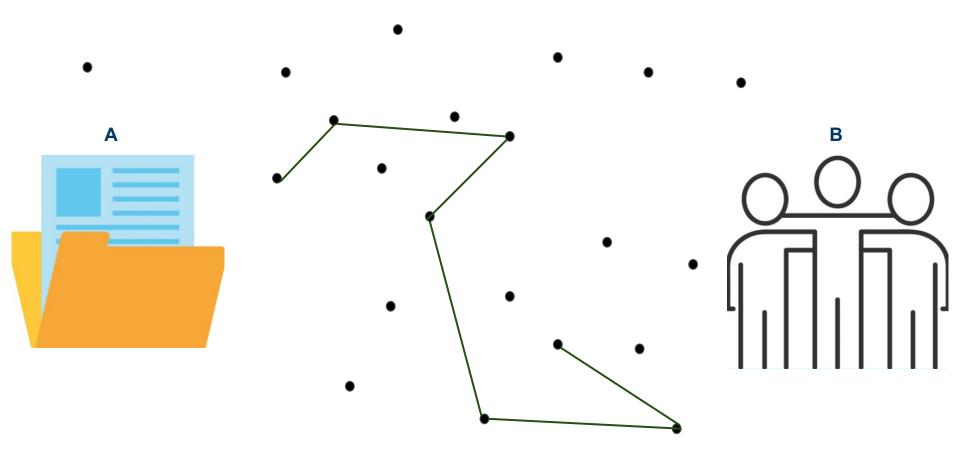
Public S3 Bucket?



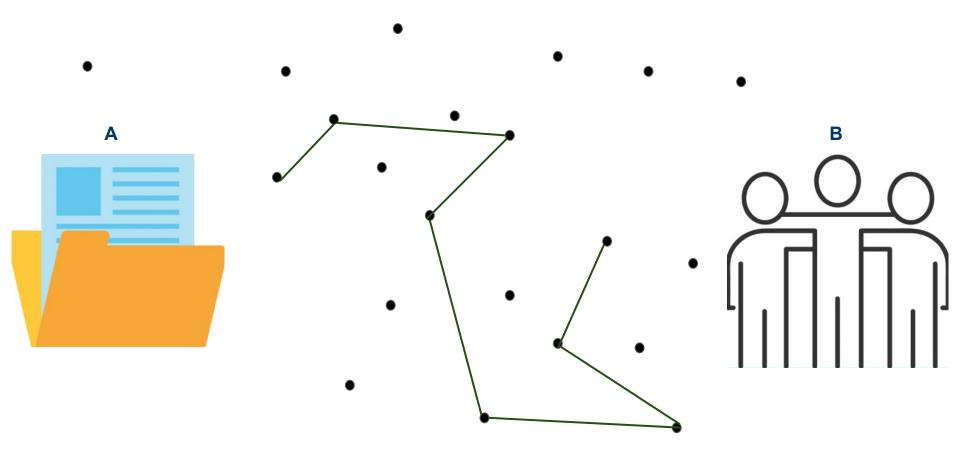
Media Shuttle?



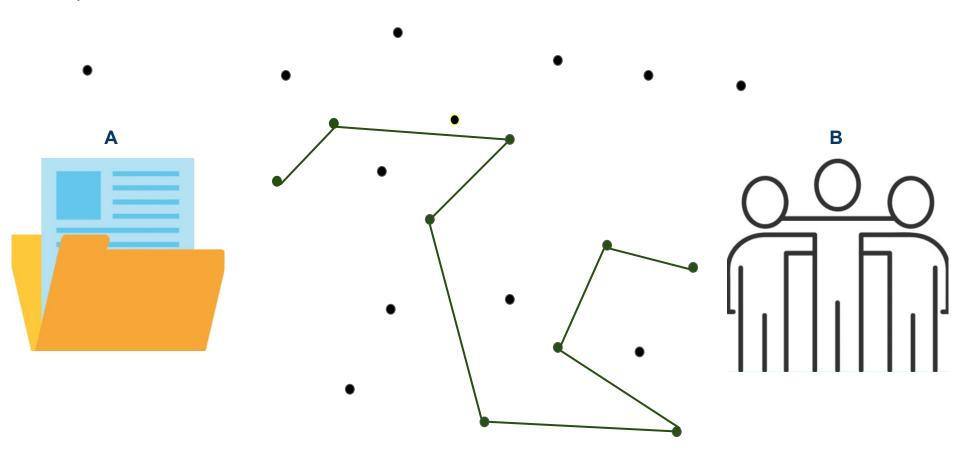
Private S3 Bucket?



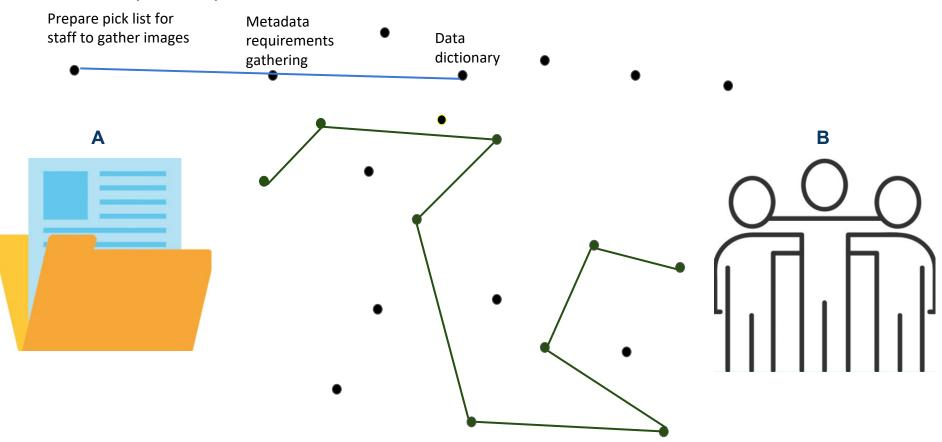
Researcher ability to update bucket policy?



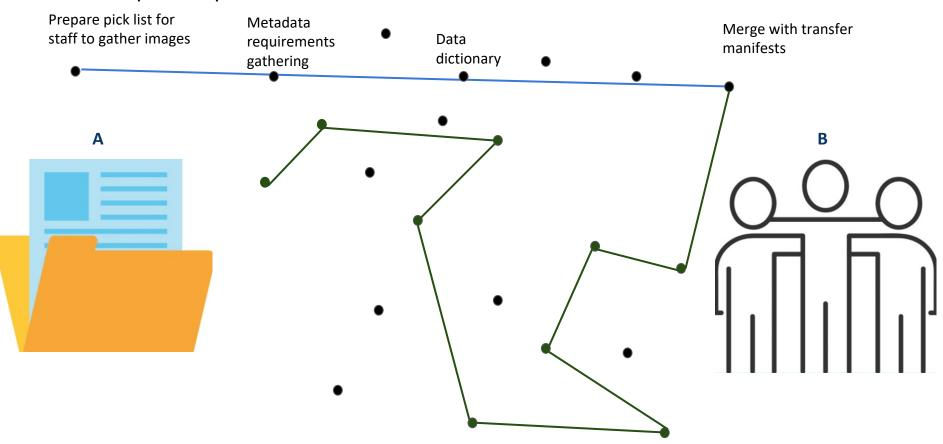
S3 push to researcher bucket! Success!!!



Metadata parallel process



Metadata parallel process continued



Storage and Computing Environment

File Format and Resolution

IAM Role Authority

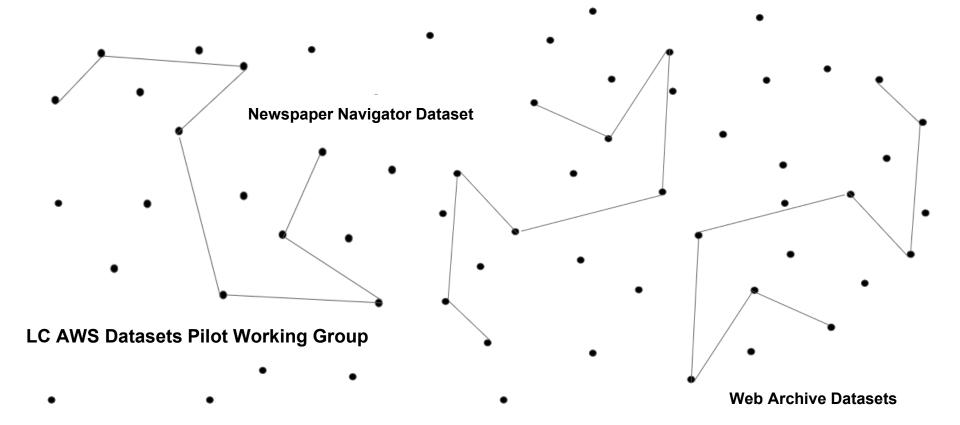
Metadata and Provenance

Deadline

Team Members and Roles

Beyond the Case Study

Computing Cultural Heritage in the Cloud Grant



Thank you to the LC team that made this happen!

Carl Watts, IDD Stephanie Barb, IDD Chris Adams, ITDD Jaime Mears, LC Labs Alice Goldfarb, LC Labs Rachel Trent, LC Geography and Map Division Meagan Snow, LC Geography and Map Division Paulette Hasier, LC Geography and Map Division Nicole Saylor, LC Labs